



Please circle the correct answer

- 1. The Earth contains about 71% of water.
 - a. True
 - b. False
- 2. A coastline is the place on the map where _____ and ____ meet.
 - a. land and water
 - b. water and ship
 - c. land and road
 - d. hill and city
- 3. The largest lake in the world is
 - a. Lake Huron
 - b. Victoria Lake
 - c. Caspian Sea
 - d. Lake Superior



- 4. What is a long, narrow, deep inlet of the sea between high cliffs called?
 - a. Inlet
 - b. Cape
 - c. Sound
 - d. Fjord
- 5. Where is the area where large quantities of volcanic eruptions and earthquakes take place?
 - a. California
 - b. Southern Plates
 - c. Pacific Ring of Fire
 - d. Hawaii

- 6. A flat topped mountain or hill with steep slopes is called a?
 - a. Cliff
 - b. Mesa
 - c. Canyon
 - d. Ridge
- 7. A water body typically found in flat, low-lying area that moves very slowly is
 - a. Stream
 - b. Bayou
 - c. Marsh
 - d. Bog



- 8. This is an image of
 - a. Coral reef
 - b. Tidal Pool
 - c. Shoal
 - d. Blowhole
- 9. Large underground pool of molten rock underneath the Earth's crust is called
 - a. Lava
 - b. Ash Cloud
 - c. Crater
 - d. Magma







4-2



Please circle the correct answer.

- 1. Prime Meridian in Greenwich, London represents
 - a. 0 degrees latitude
 - b. 180 degrees latitude
 - c. 0 degrees longitude
 - d. 180 degrees longitude
- 2. Which is the highest mountain peak in the United States?
 - a. Mount McKinley in Alaska
 - b. Mount Rainier in Washington
 - c. Mount Whitney in California
 - d. Mount Elbert in Colorado

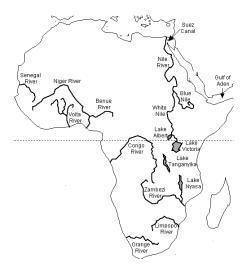


- 3. Which is the longest river in Europe?
 - a. Volga River
 - b. Danube River
 - c. Dnieper River
 - d. Rhine River

4. A narrow strip of land connecting two larger land areas, usually with water on either side is called



- a. Peninsula
- **b.** Strait
- c. Bay
- d. Isthmus



- 5. What African river empties out on the east to the Indian Ocean?
 - a. Congo
 - b. Zambezi
 - c. Niger
 - d. Nile
- 6. What is the longest river in Africa?
 - a. Congo
 - b. Zambezi
 - c. Niger
 - d. Nile





4-3

Fill in the capitals of 25 or more US states shown below



United States of America







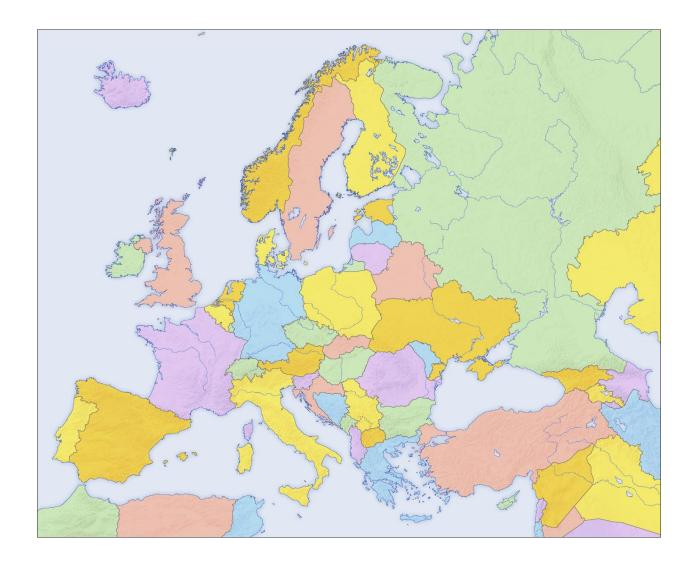


4-4

4th Grade – Africa Name_____ Teacher's Name_____ Fern Bluff RRISD PTA – Geography Superstars



Identify the names of at least 10 countries in the Europe map shown below







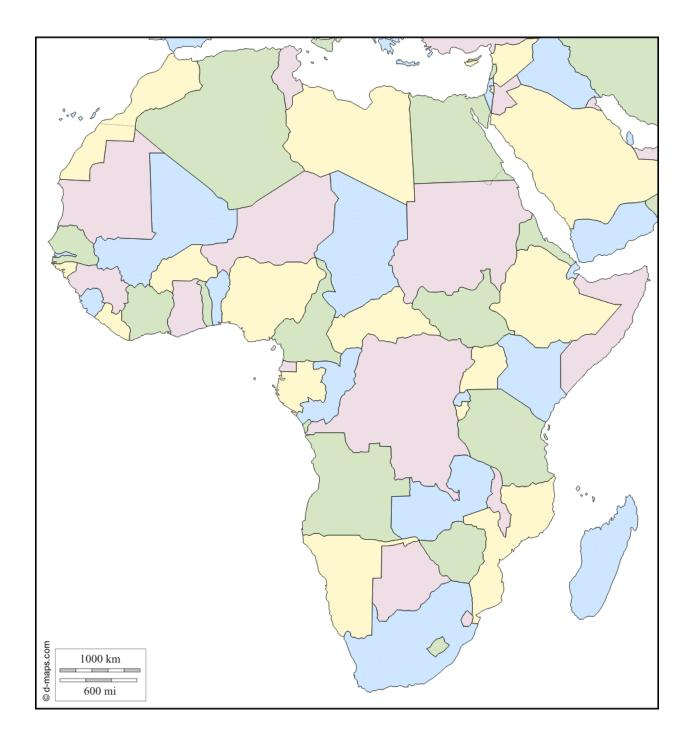


4th Grade – Africa Name _____ Teacher's Name_ Fern Bluff RRISD PTA – Geography Superstars



Identify the names of at least 10 countries in the map of Africa shown below











4-6

This land is their land



- 1. Identify this European country?
 - a. Hungary
 - b. Poland
 - c. Denmark
 - d. Germany



- 2. Identify this European country?
 - a. France
 - b. Germany
 - c. Spain
 - d. Portugal



- 3. Identify this European country?
 - a. Norway
 - b. Sweden
 - c. Denmark
 - d. Finland



- 4. Identify the smallest African country?
 - a. Djibouti
 - b. Lesotho
 - c. Gambia
 - d. Rwanda



- 5. Identify the largest country in African mainland?
 - a. Senegal
 - b. Rwanda
 - c. Sudan
 - d. South Africa



- 6. Which country was Nelson Mandala the leader of?
 - a. South Africa
 - b. Nigeria
 - c. Egypt
 - d. Mozambique





	N	0 /	
-	N.C.		

4 th Grade – Africa Name	Teacher's Name
-------------------------------------	----------------

4-7

Match the countries to the CAPITALS (Europe & Africa

Namibia	Berlin

Malawi Stockholm

Poland Kigali

Sweden

Mozambique Ankara

Latvia Freetown

Germany

Hungary

Portugal Windhoek

Botswana Budapest

Kenya Warsaw

Rwanda

Turkey Maputo

Romania Gaborone

Libya

Sierra Leone Bucharest







4th Grade-Africa Name _____ Teacher's Name _____ Teacher's Name _____ Fern Bluff RRISD PTA – Geography Superstars



Know thy Neighbor

4-8

- 1. Germany shares borders with most number of countries in Europe. How many countries does it border?
 - a. 10
 - b. 6
 - c. 9
 - d. 7
- 2. Which one of these countries is not a Mediterranean country?
 - a. Italy
 - b. Greece
 - c. Portugal
 - d. Hungary
- 3. Which of these countries is a Balkan country?
 - a. Germany
 - b. Greece
 - c. France
 - d. Switzerland
- 4. What connects Africa with Asia?
 - a. Isthmus of Suez
 - b. Isthmus of Panama
 - c. Isthmus of Gibraltar
 - d. Isthmus of Tehuantepec
- 5. What African country is to the south of Egypt?
 - a. Israel
 - b. Libya
 - c. Chad
 - d. Sudan

- 6. Which one of these countries is not a part of the United Kingdom?
 - a. Scotland
 - b. Iceland
 - c. Northern Ireland
 - d. England
- 7. Which neighboring country of Mali is the largest African country by population?
 - a. Mauritania
 - b. Niger
 - c. Algeria
 - d. Nigeria
- 8. Which neighboring country of Mali is the largest African country by area?
 - a. Mauritania
 - b. Niger
 - c. Algeria
 - d. Nigeria



- 9. Which country is to the west of Sweden?
 - a. Finland
 - b. Russia
 - c. Poland
 - d. Norway







4th Grade-Africa Name______ Teacher's Name_ Fern Bluff RRISD PTA – Geography Superstars

4-9



Match the flag to the country

(Europe and Africa)









Germany

Chad

Burundi

Switzerland

Liberia

Burundi

Republic of Macedonia

Niger

United Kingdom

Sudan





4-10

Show me the money!

- 1. The Krone is the main currency of which of these countries?
 - a. Finland
 - b. Netherlands
 - c. Estonia
 - d. Denmark
- 2. Euro is not the currency in which member country of the European Union?
 - a. Netherlands
 - b. Finland
 - c. Greece
 - d. Bulgaria
- 3. What is the currency of Russia?
 - a. Ruble
 - b. Euro
 - c. Sterling
 - d. Dinar
- 4. British pound is more than US dollar.
 - a. True
 - b. False
- 5. Kwanza is the currency of which African country?
 - a. Gabon
 - b. Algeria
 - c. Angola
 - d. Cameroon

- 6. Which African country is the poorest in the world?
 - a. Guinea
 - b. Republic of Congo
 - c. Togo
 - d. Eritrea
- 7. In 2014, which European country was declared the second richest economy in the world?
 - a. United Kingdom
 - b. Germany
 - c. Luxemborg
 - d. Norway
- 8. Which African country other than South Africa is one of the top 10 gold producers in the world?
 - a. Libya
 - b. Ghana
 - c. Tanzania
 - d. Zambia
- 9. What indicator is used to measure a country's economy
 - a. Per Capita Income
 - b. Number of Gold Mines
 - c. Population
 - d. Gross Domestic Product





4-11

Waterways

- 1. What water body separates Africa from the Middle East?
 - a. Red Sea
 - b. Arabian Sea
 - c. Atlantic Ocean
 - d. Mediterranean Sea



- **2.** Which river in Europe flows through the most number of capital cities?
 - a. Seine
 - b. Danube
 - c. Thames
 - d. Manzanares
- 3. Rome lies in the banks of which river?
 - a. Rhine
 - b. Tiber
 - c. Tagus
 - d. Danube
- 4. Which of these rivers does not drain into the North Sea?
 - a. Thames
 - b. Rhine
 - c. Rhone
 - d. Elbe

- 5. Which ocean lies between Europe and Africa on one side, and North America and South America on the other?
 - a. Pacific Ocean
 - b. Atlantic Ocean
 - c. Arctic Ocean
 - a. Indian Ocean
- 6. Which sea is a land locked sea in Europe?
 - a. Black Sea
 - b. North Sea
 - c. Mediterranean Sea
 - d. Norwegian Sea



- **7.** What is the second largest river in Africa?
 - a. Nile
 - b. Zambezi
 - c. Niger
 - d. Congo







4-12

Tourist Attractions





- 1. Where is the Stonehenge located?
 - a. Ireland
 - b. Scotland
 - c. United Kingdom
 - d. Iceland



- 2. Big Ben in London is the great bell on what clock tower?
 - a. Charles Tower
 - b. Elizabeth Tower
 - c. King George Tower
 - d. King Arthur Tower
- 3. Zimbabwe is the home of the world's largest sheet of falling water known as
 - a. Victoria Falls
 - b. Blue Nile Falls
 - c. Ashima Falls
 - d. Tagbo Falls
- 4. Tanzania's oldest and most popular national park is
 - a. Masai Mara
 - b. Serengeti
 - c. Solio Reserve
 - d. Yankari



- 5. What city is the home of this pyramid?
 - a. Cairo
 - b. Alexandria
 - c. Al Mansura
 - d. Giza
- 6. What is the world's most visited museum?
 - a. Vatican Museum
 - b. British Museum
 - c. Louvre Museum
 - d. Guggenheim Museum



- 7. The world's largest hot and dry desert is
 - a. Sahara
 - b. Namib
 - c. Kalahari
 - d. Arabian







4-13

Tourist Attractions



- 1. The Canary Islands are part of which country?
 - a. Morocco
 - b. Madagascar
 - c. Spain
 - d. United Kingdom



- 2. The Coliseum is located in
 - a. Italy
 - b. Greece
 - c. Turkey
 - d. Spain



- 3. Saint Basil's Cathedral is in
 - a. Vatican City
 - b. Moscow
 - c. Netherlands
 - d. Austria



- 4. The Eiffel Tower is located in
 - a. London
 - b. Paris
 - c. Berlin
 - d. Zurich



- 5. The Parthenon dedicated to Goddess Athena is located in
 - a. Macedonia
 - b. Portugal
 - c. Greece
 - d. Italy



- 6. Neuschwanstein Castle, an inspiration for Disney's Sleeping Beauty castle, is in
 - a. Austria
 - b. Czech Republic
 - c. Belgium
 - d. Germany





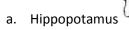
4-14



Trivia

- 1. Which country is the smallest country in the world?
 - a. Liechtenstein
 - b. Vatican City
 - c. Kosovo
 - d. Andorra
- 2. What is the location of Lanfairpwllgwyngyllgogerychwyrndrobwlllla ntysiliogogogo?
 - a. Wales
 - b. Scotland
 - c. England
 - d. Does not exist anywhere
- 3. What is Sahel?
 - a. A plant found commonly in Africa with many useful properties
 - b. A language spoken in Central Africa
 - A semi-arid region separating the Sahara desert from the Sudanian savanna
 - d. A tropical disease that is common to Central Africa
- 4. Which of these is a true fact about Europe?
 - a. Europe is second largest continent in the world.
 - b. Europe does not have any deserts.
 - c. Europe does not have any mountains.
 - d. Europe is bounded by the Pacific Ocean and the Arctic Ocean
- 5. Penguins can be found in Africa.
 - a. True
 - b. False

- 6. The Statue of Liberty was a gift to United States from
 - a. France
 - b. Italy
 - c. United Kingdom
 - d. Spain
- 7. The original name of Africa Ifriqiya translates to?
 - a. Land of Animals
 - b. Enormous Place
 - c. God's country
 - d. Sunny Place
- 8. Which animal's name originates from Afrikaans language meaning 'earth pig'?





c. Tapir



d. Warthog



4-15

Please circle the correct answer.

- 1. Where is "Old Faithful" located?
 - a. Arkansas
 - b. Georgia
 - c. Wyoming
 - d. Washington
- 2. What city is also referred to as the "Big Apple".
 - a. Boston
 - b. Philadelphia
 - c. Austin
 - d. New York
- 3. Which state is also referred to as "Sunshine State"?
 - a. Florida
 - b. Texas
 - c. Oregon
 - d. South Carolina
- 4. Which state is also referred to as "the Windy city"?
 - a. El Paso
 - b. Chicago
 - c. Boston
 - d. Berlin
- 5. Which city has the nickname "the City of Brotherly Love"?
 - a. Austin
 - b. San Antonio
 - c. Philadelphia
 - d. Phoenix



- 6. What city is the Liberty Bell located in?
 - a. Philadelphia
 - b. Memphis
 - c. Baltimore
 - d. Fort Worth



- 7. What city is the Space Needle in?
 - a. Dallas
 - b. Phoenix
 - c. Seattle
 - d. Atlanta



- 8. If you wanted to see the "Hollywood" sign, what state would you go to?
 - a. Kentucky
 - b. Mississippi
 - c. California
 - d. North Dakota



